

#### Regional Active Transportation Roundtable

REGION

February 2, 2024

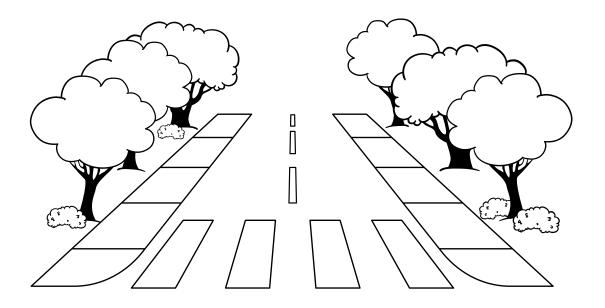
### Agenda

- Welcome & Introductions
- Regional Active Transportation Inventory Map Update
- What's Next for the Roundtable?
- Announcements
- Next Meeting & Closing Thoughts



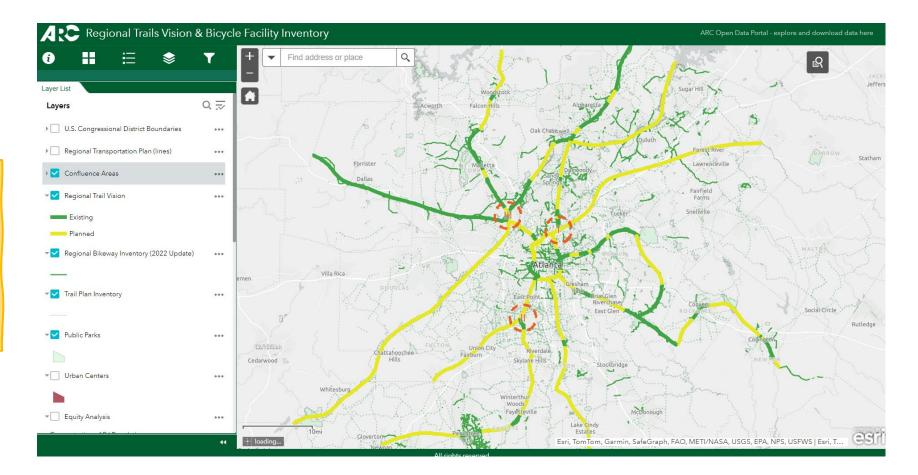
#### Welcome

- Introductions
- Background of Regional Trails Roundtable
- New focus on all active transportation
- Goals of today's meeting





Our goal is to update our Regional Active Transportation Facility Inventory!





- What are we including?
  - Existing facilities
    - Trails
      - Side paths, multi-use paths, park trails
      - 8 feet wide or greater
    - Bike lanes
      - Protected, buffered, and conventional
      - 4 feet wide or greater



Source: PATH400



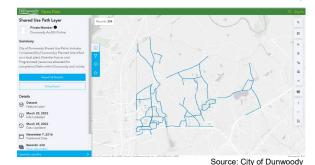
#### Fields for each existing facility

- Name
- Specification (Note type)
- Facility Type (Bike Lane, Protected Bike Lane, Multi-Use Path)
- Construction Year
- Construction Material
- City
- County
- Width (feet)
- Length (feet)
- Length (miles)



- Where have we pulled facility data from so far?
  - 2022 inventory as our starting point to build upon
  - County GIS portals
  - City GIS portals and City requests
  - AllTrails KMZ files
  - PATH foundation GIS files
  - Campus Facility Maps
  - Google Maps (trails & dedicated lanes)





Out & back

p Creek Greenway Ti

)iscover this 5.1-mile out-and-back trail near Lilburn, Georgia. Generally considered in easy route, it takes an average of 1 h 35 min to complete. This is a popular trail for oad biking. running. and walking, but vou can still eniov some solitude during quiete



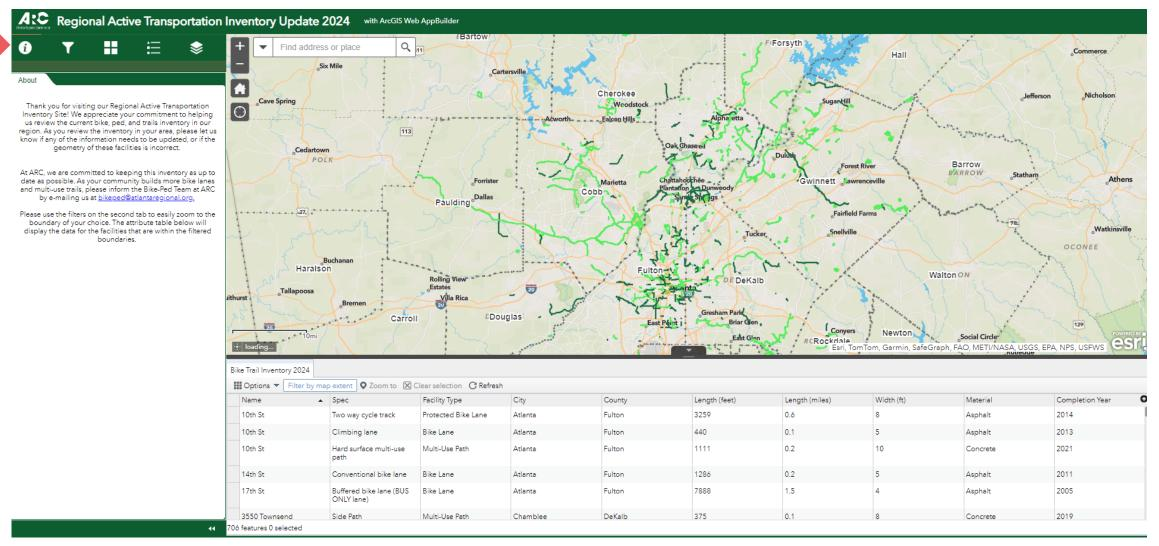


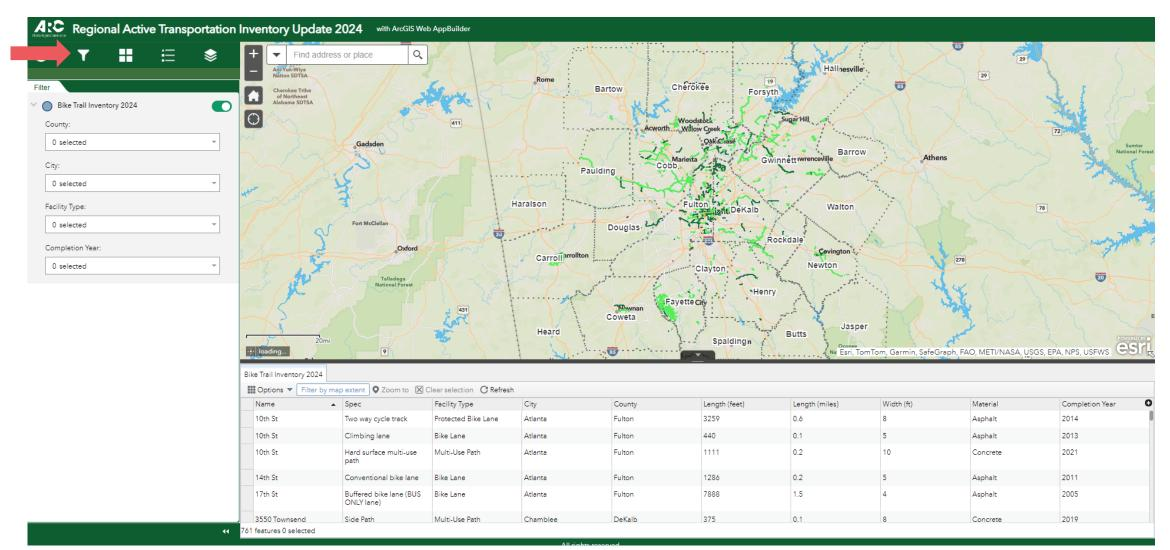


- What do we need from you?
  - Our current bike and trail facility database has over 750 facilities
  - We need your help reviewing what is in your area or an area you are very familiar with!
  - Please visit our site to review!
    - Are the facilities we have included correct?
    - Are the field inputs correct (width, year of construction)?
    - Are there facilities missing that need to be added?

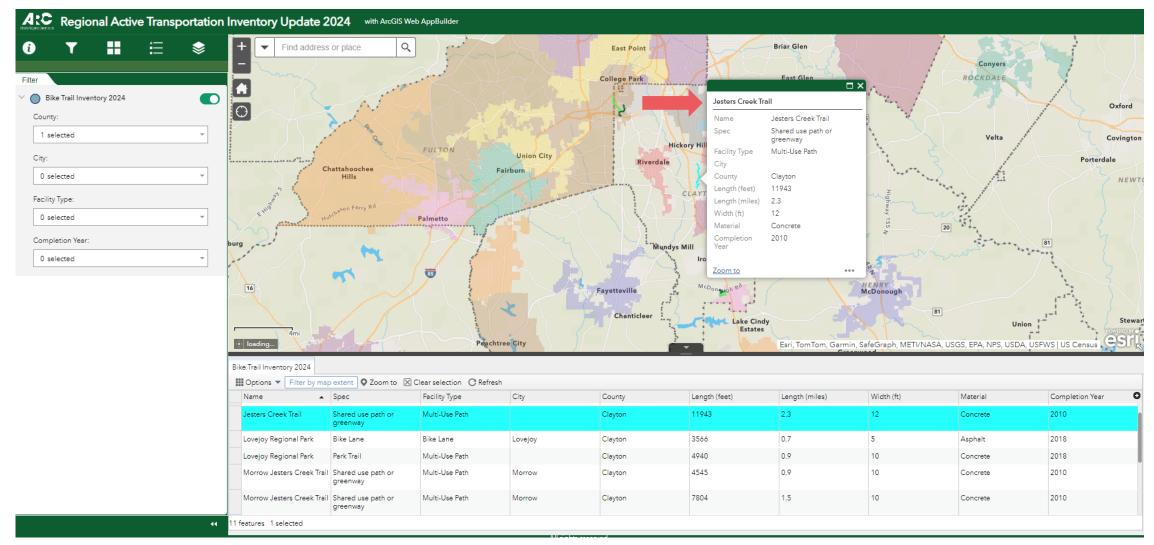
- If you or someone from your agency has these as a database, please share it with us!
- As new facilities are constructed, please send the shapefiles to Ansley Goddard (agoddard@atlantaregional.org) or the Bike Ped e-mail address (bikeped@atlantaregional.org)











The ideal map will eventually include programmed AND planned bike, pedestrian, and trail projects that can be added and removed from the interactive online map



ARC will reach out to you all regarding a way to collect this information!



#### **Future of Roundtable Discussion**

Please use this QR Code to visit our Public Input site for interactive questions about the future of this group!



#### Announcements

- Chattahoochee Riverlands
- Flint River Reconnecting Communities
- E-Bike Rebate for City of Atlanta
- IP Cookbook and criteria for Regional Trails Plan & pedestrian criteria
- Sidewalk Inventory (Revamp)
- Group Announcements



# **Next Meeting & Closing Thoughts**

- Virtual, In-Person, or Site Visit Stay tuned!
- Please email <u>bikeped@atlantaregional.org</u> to be added to the Active Transportation mailing list!

