

**Community Resources Committee - May 12, 2021** 

# WHAT IS CDAP?

The Community Development Assistance Program (CDAP) provides planning assistance to local governments, CIDs, & non-profits across the 10-county metropolitan region to undertake local planning activities that advance the goals of the Atlanta Region's Plan.

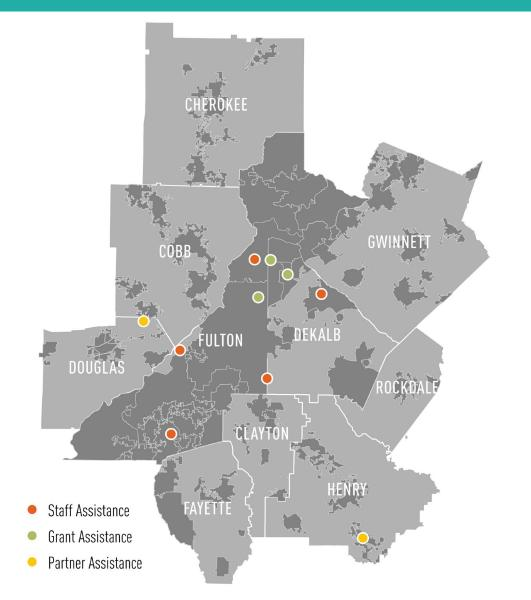
### **PROGRAM GOALS:**

- Implement the Atlanta Region's Plan at the local level
- Advance socially equitable planning processes & outcomes
- Promote community resiliency to safeguard against future shocks & stressors
- Foster comprehensive, inclusive, & meaningful community engagement

**PRIORITY ISSUE AREAS** 

Lifelong Communities Creative Historic Placemaking **Preservation CDAP PRIORITY** Smart Green **ISSUE AREAS** Communities Infrastructure Workforce Access to Development **Healthy Food** Affordable Housing

# **2021 CDAP SELECTED PROJECTS**



#### Staff Assistance:

- Fairburn Community Garden Plan
- Sandy Springs Flood Mitigation & Resilience Strategy
- South Fulton Citizen Board Training
- South River Forest Land Use Plan
- Tucker Arts in the Alleys Initiative

#### **Grant Assistance:**

- Chamblee Housing Study
- Dunwoody Edge City 2.0 Redevelopment Plan
- Livable Buckhead Employer Assisted Housing Study

#### Partner Assistance:

- Lithia Springs Character Area Implementation Strategy
- Locust Grove Zoning Ordinance Audit





### FAIRBURN COMMUNITY GARDEN PLAN


### **APPLICANT: CITY OF FAIRBURN**

#### **DESCRIPTION:**

The City of Fairburn aspires to develop a community garden that will stimulate social interaction among residents, increase physical activity, and provide an area with limited access to grocery stores with access to fresh, healthy produce. The completed plan will identify sites across the city for future community gardens, elements to include in each garden, as well as implementation strategies and potential funding sources.

#### **PRIORITY AREAS:**

Access to Healthy Food



### **SANDY SPRINGS FLOOD MITIGATION & RESILIENCE STRATEGY**


#### **APPLICANT: CITY OF SANDY SPRINGS**

#### **DESCRIPTION:**

Developing this strategy would be a first step in Sandy Springs' establishment of a comprehensive climate resilience plan. The flood mitigation and resilience component of the plan will unify current existing work on the city's flood issues. As part of this process, the city will work with ARC's City Simulator to accurately predict its infrastructure's vulnerability to threats such as flooding. The city will incorporate the resulting report into its eventual resilience plan.

#### **PRIORITY AREAS:**

Green Infrastructure





## **CHAMBLEE HOUSING STUDY**

### **APPLICANT: CITY OF CHAMBLEE**

#### **DESCRIPTION:**

This housing study will evaluate the city's housing for demographic, economic, and affordability data — establishing the number of residents who are cost-burdened, that is, paying 30% or more of their income on housing. The study will also develop recommendations for improving housing stability and affordability.

#### **PRIORITY AREAS:**

- Housing Affordability
- Lifelong Communities



# **DUNWOODY EDGE CITY 2.0 REDEVELOPMENT PLAN**

### **APPLICANT: CITY OF DUNWOODY**

#### **DESCRIPTION:**

This redevelopment plan will create a vision for Perimeter Center. This vision will incorporate new mixed use and multifamily development based on three different growth scenarios: low, medium, and high. Residents and other stakeholders will then be invited to review the plans and provide input on the future of this area.

#### **PRIORITY AREAS:**

- Housing Affordability
- Lifelong Communities



